Fostering Attention to Surface Water Issues with Paddlers, Photographers, River Angels and Citizen Scientists

John Sullivan Retired WDNR Water Quality Specialist




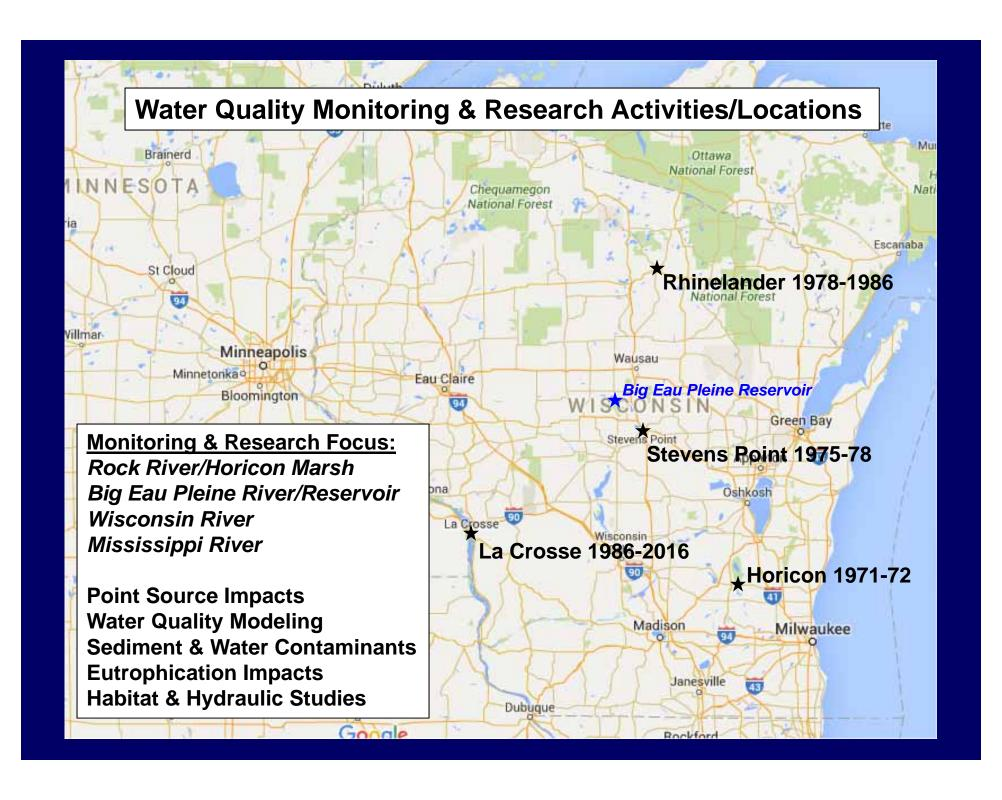


Outline

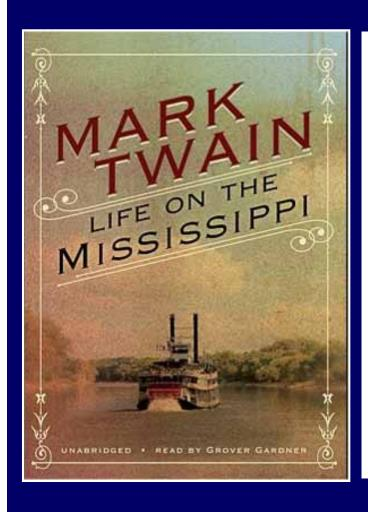
- My Monitoring Background
- River Angel, Paddling & Photography Networks
- Social Media Facebook
- News Media

Focus: Mississippi River & La Crosse River Marsh





Raising Resource Awareness Through Books



DOWN HISTORIC WATERWAYS

SIX HUNDRED MILES OF CANOEING UPON ILLINOIS AND WISCONSIN RIVERS

BY

REUBEN GOLD THWAITES


SECRETARY OF THE STATE HISTORICAL SOCIETY OF WISCONSIN EDITOR OF "THE JESUIT RELATIONS," ETC.

Second edition, revised, with

New Preface and with full-page Illustrations from photographs



CHICAGO
A. C. McCLURG & CO.





River Angels








Examples of Assistance Provided

River Information
Water
Shower
Campsite or Bed
Food

Ride for supplies Ride to Itasca/Start Wash Clothes

Electricity (charging)
WIFI – Internet access
Computer access
TV (news & weather

Moral Support & Encouragement



Focused Waterway Groups:

Missouri River Paddlers Mississippi River Paddlers Lower Mississippi River Paddlers



Causes

Juvenile Diabetes Research Breast Cancer Research Post Traumatic Stress - Vets Suicide Prevention Buddies not Bullies

Climate Awareness
Water Quality – Citizen Scientists
Education – Augsburg College

Youth Camps Youth Homes

History Museums



Media Coverage



Fresh off Appalachian Trail, former Marine paddling Mississippi River







Big River Magazine

By John P. Sullivan

The paddling season started early this year, with the departure of the Rediscover North Amertca Expedition at the Gulf of Mexico on January 2 (see Big River, May-June 2015). Six paddlers launched sheir three canoes into the Gulf of Mexico, then proceeded up the Archafalava River to the Mississippi, There they sumed their cannes too the swift cold waters of the Mississippi and paddled all the way to the mouth of the Minnesona River at St. Paul. Fortunately the river was unusually low last spring, but cold weather, snow and toe slowed their progress at times. The expedition crossed Minnesota via the Minnesoea and Red rivers and then followed a maze of big lakes and rivers in Canada 10 reach the Arcsic Ocean September 2, after paddling 5,230 miles.

Another ambietous paddler, Steve



Top: Richard Sajourner approaches Lock & Dam 5. (John Sailtvan) Above: Alvasum Pahl and Leanne Davix pass St. Louix, (Leanne Davis)

Possele, an empred a similar ortp from the Gulf on March 3 and struggled with high water until reaching Memphis on April 11. There Steve guts the river and constnued his adveneure on bicycle - peddling into New York Cley on June 21.

In 2015, a socal of 51 thru-paddlers started at the source of the Mississippt River, Lake Jeasca, from Just after ice-out in mid-May through early September. One notable paddler, Dale Sanders, who had buse surned 80, searsed with three friends and a film crew on May 15. They bassled snow scorms and cold windy weather early in their erip near Bemidji, Minn. Dale's paddling pareners had a hard sime keeping up with him as he pursued his goal of reaching the Gulf in 80 days! Dale paddled too the Gulf on August 15 with as least three of the original team members - Richard Sojourner, Austin Graham and Brad Tallens - raising more than \$23,000 for the Juvenile Diabetes Research Foundation.


Bueh Dale and Richard complesed their trips in 80 days of paddling. However, Richard took a break in late July as Vicksburg, Miss., due so hear



Mississippi River Mayfly Emergence Monitoring





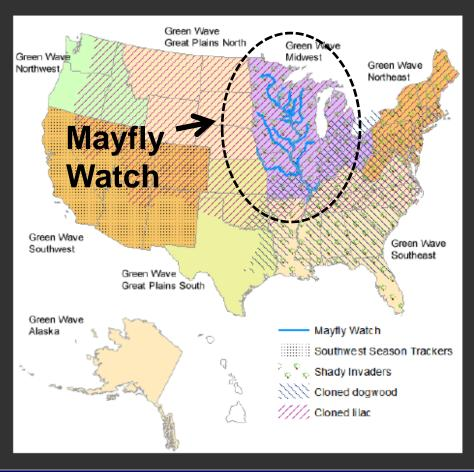


USA National Phenology Network - Mayfly Watch



•

2016 Regional Phenology Campaigns



Mississippi River Photos Facebook Group



Information and Education River History River Geography River Ecology Environmental Problems Wildlife Monitoring
Phenology Monitoring
Invasive Species Distribution
Hydrology & Weather
Cultural Events

Mississippi River Photo Shoots

February 1, 2015 July 4, 2015











Friends of the La Crosse Marsh

Vegetation Plantings
Water Level Monitoring
Trail Maintenance
Habitat Enhancement
Education



La Crosse River Marsh Strategic Plan Prepared by Friends of the La Crosse River Marsh









March 2016



Expansion of wild rice in the La Crosse Marsh provides ...

www.wxow.com/.../expansion-of-wild-rice-in-the-la-crosse-marsh.... WXOW ▼ Sep 18, 2015 - Expansion of wild rice in the La Crosse River Marsh means a positive change for the animals that inhabit that area. Friends of the La Crosse ...
You've visited this page 2 times. Last visit: 3/29/16

La Crosse marsh sites selected for wild rice growing project ...
www.washingtontimes.com/.../la-crosse-river-sites... ▼ The Washington Times ▼
Sep 15, 2015 - An advocacy group hopes to boost the wild rice growing in the La

Crosse River marsh. Its goal is to improve habitat for migrating waterfowl and ... You've visited this page 5 times. Last visit: 3/29/16

Group hopes to grow wild rice in marsh - La Crosse Tribune lacrossetribune.com/...wild-rice...marsh/article_0293b... ▼ La Crosse Tribune ▼ Sep 15, 2015 - A wood duck swims among cattails Monday in the La Crosse River Marsh. The Friends of the La Crosse Marsh want to try growing wild rice in ... You visited this page on 3/29/16.



Spokesman John Sullivan, a retired water quality biologist with the Wisconsin Department of Natural Resources, said the sites involved in the







Pathways to the Mississippi



Status Update of a Citizen-Scientist Mayfly Emergence Monitoring Network for the UMR

Mark Steingraeber USFWS La Crosse FWCO UMR Mayfly Watch Campaign









nature's notebook