

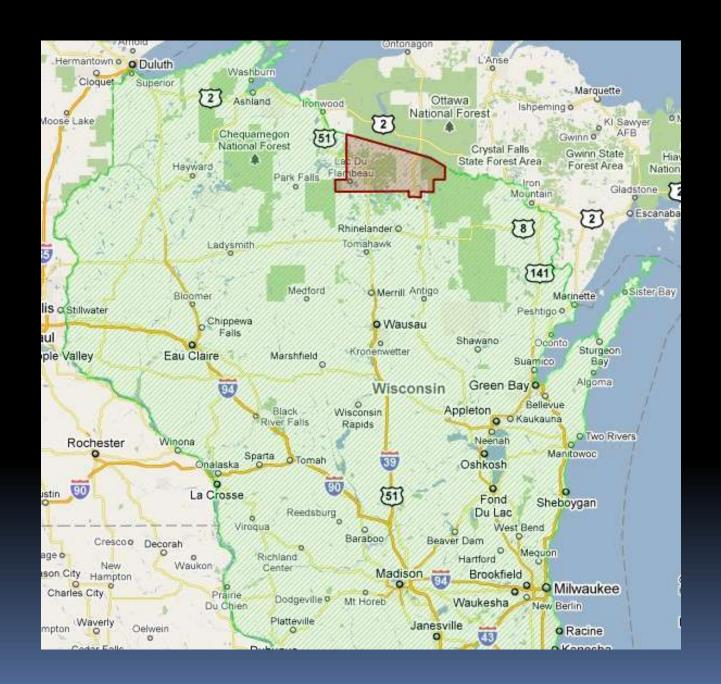
PRESQUE ISLE WILDERNESS WATERS PROGRAM



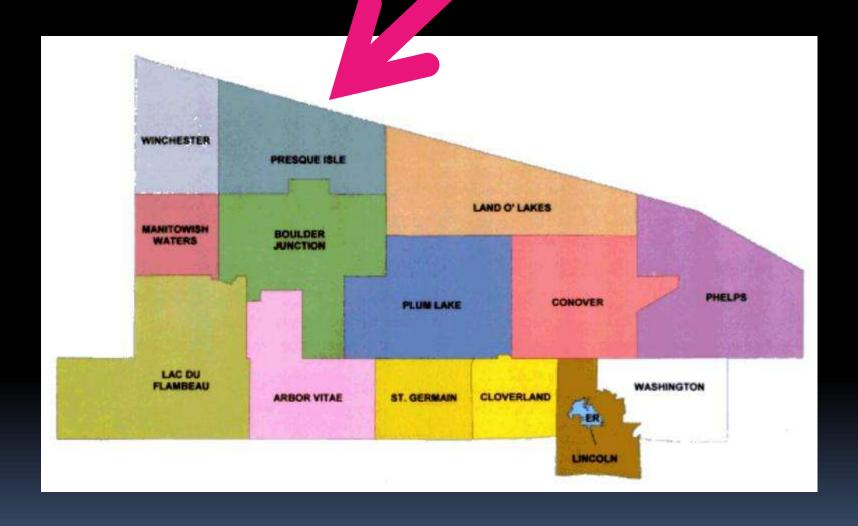
Presque Isle Town Lakes Committee White Water Associates, Inc. Presenter: Dean Premo, Ph.D.

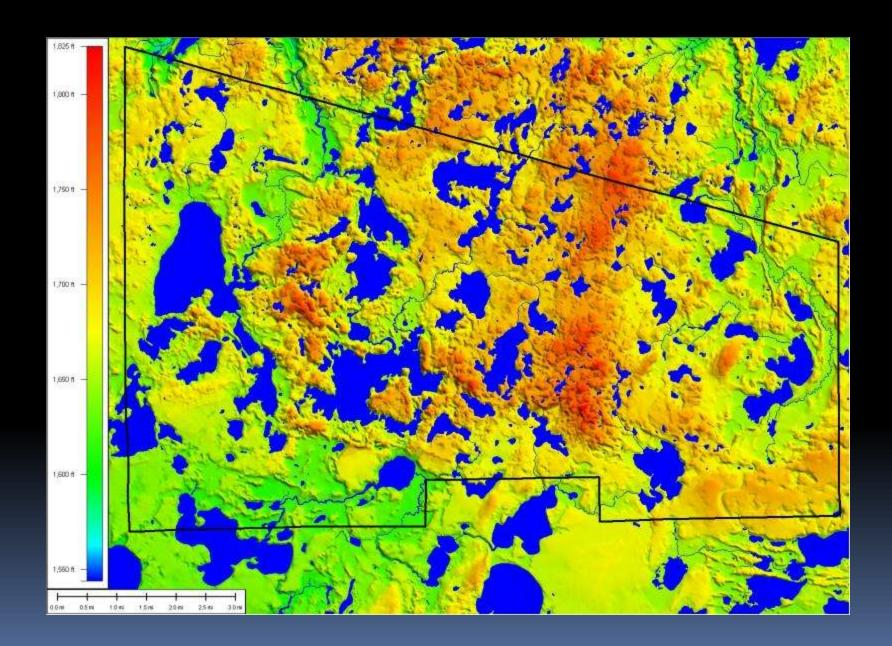
"Almost an island"





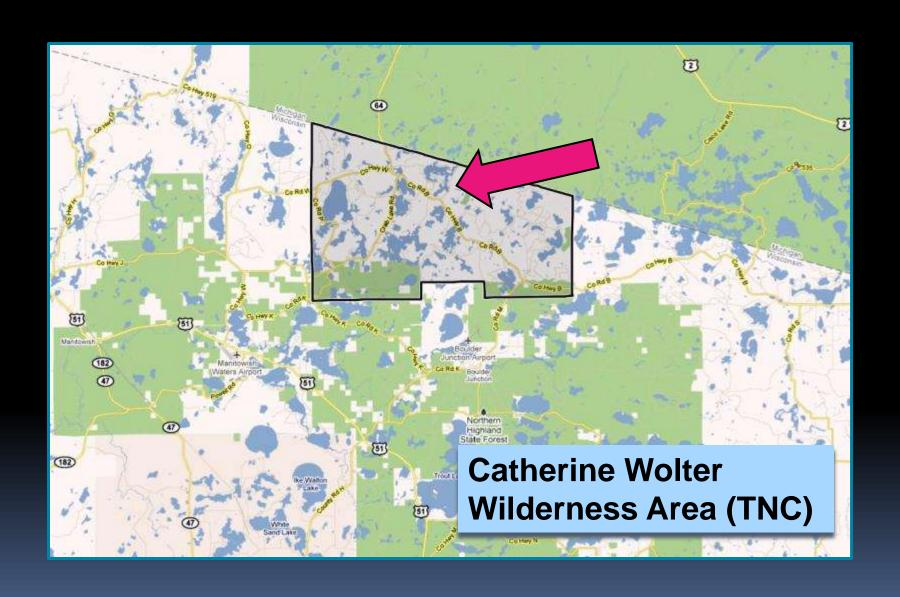


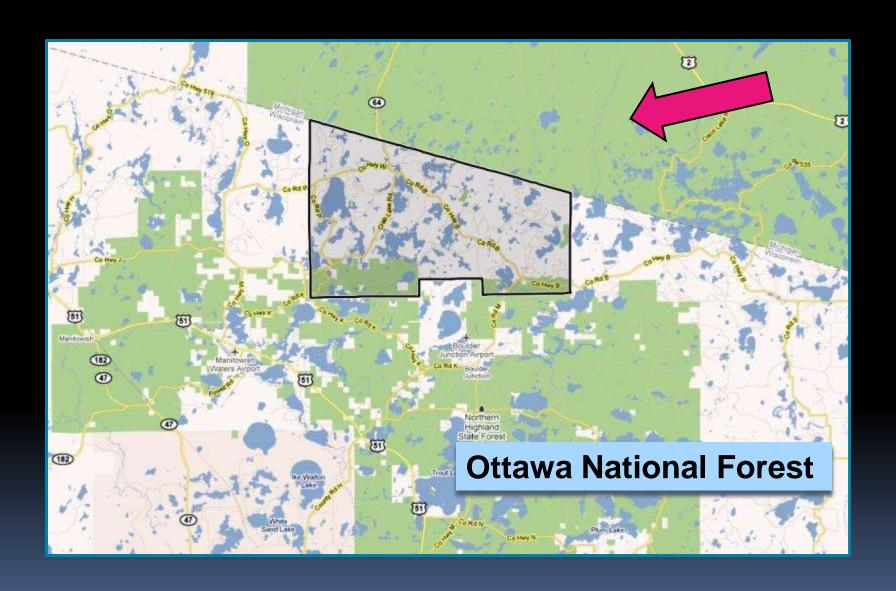


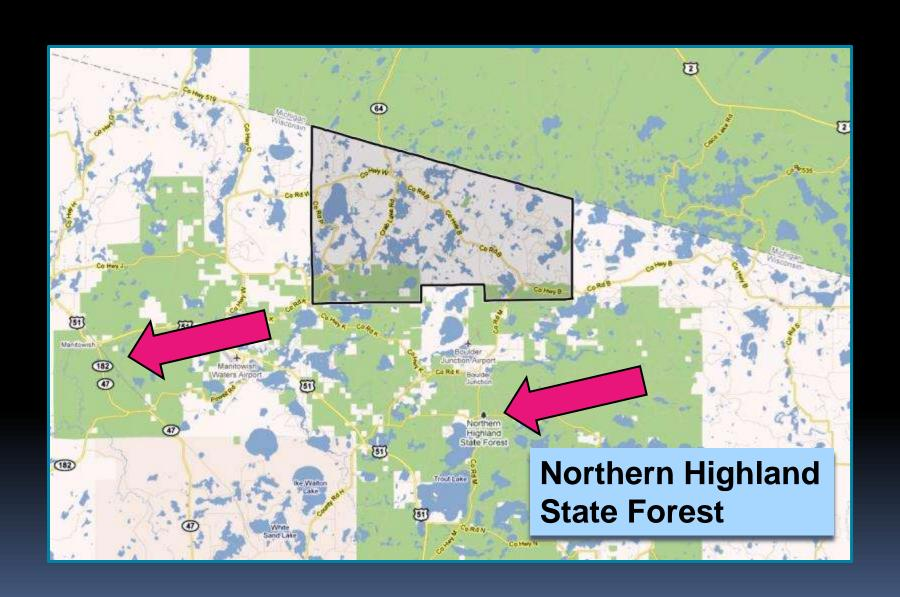


Delineating watersheds



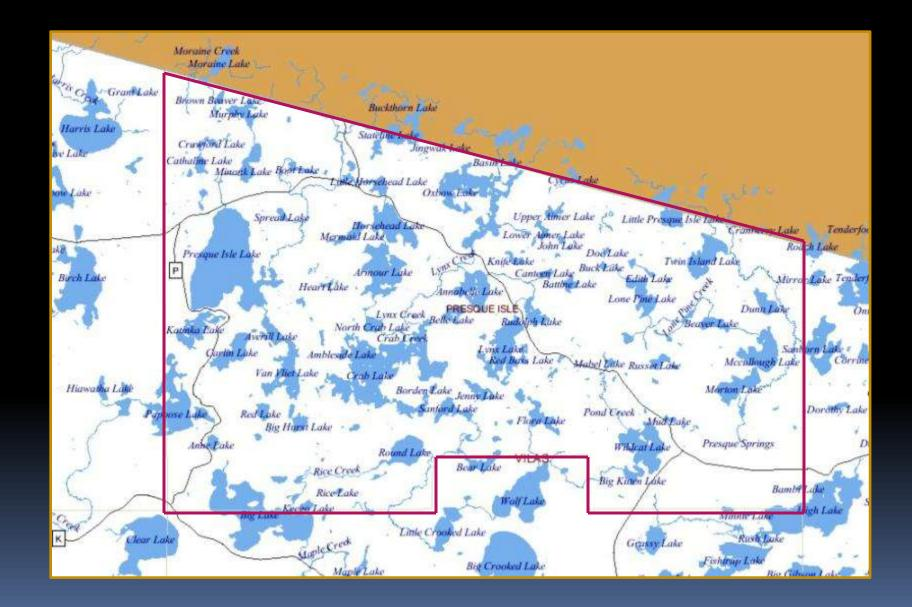








- Popular fishery
- Half day drive from major cities
- Chamber Walleye Tournament
- Lions Kid's Fishing Contest
- Bob Ellis Row Trolling Tournament
- Annual World Championship Musky Classic



Overview of presentation:

- (1) Introduction to Presque Isle Township
- (2) Presque Isle Town Lakes Committee
- (3) Aquatic Plant Surveys
- (4) Wilderness Waters Program: Waterscape Wide Planning

Presque Isle Town Lakes Committee

- Created by the Town Board in 2005
- Purpose: learn about and address AIS concerns
- Involve Presque Isle lake associations
- 30 residents from 10 lake associations
- PITLC meets monthly on 2nd Tuesday (bimonthly the winter months)


A Practical Mission for PITLC:

"Our mission is to learn all we can about invasive species, to apply for as much grant money as the DNR will give us for projects, to find out what is and is not in our lakes, to monitor our lakes, to inform the public that we are worried, and, should we find invasive species in any of our lakes, to undertake treatment plans while the invasion is still in its infancy."

PITLC activities and accomplishments:

- (1) Education
- (2) Monitoring
- (3) Plant survey
- (4) Planning & Preparation

Education: Learning about AIS



Education: Information kiosks










Education: Clean boats – clean waters




Education: more activities

- Labels on bait containers
- Booth at the Country Fair
- Fishing tournaments handouts
- Articles to newspapers


Education: Children




Monitoring: CLPOA Ecology Committee



Monitoring: Plant identification



Monitoring: Adopt-a-shoreline



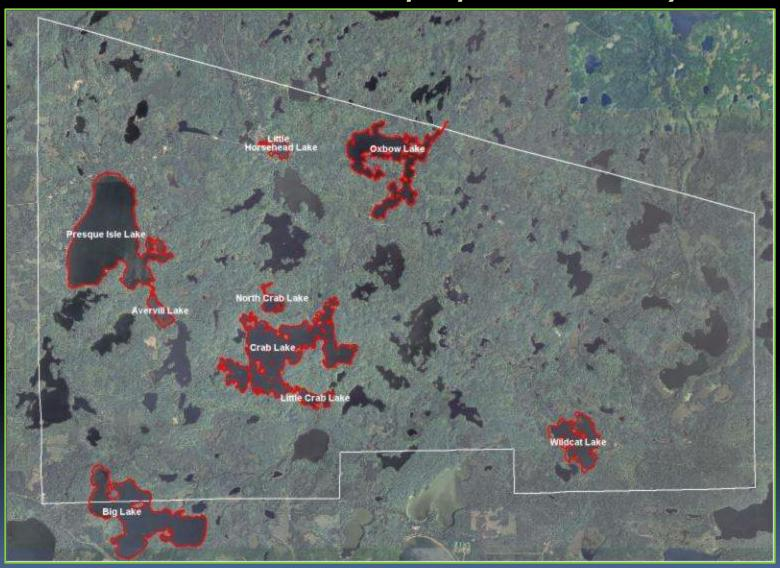
Monitoring: CLPOA CB-CW

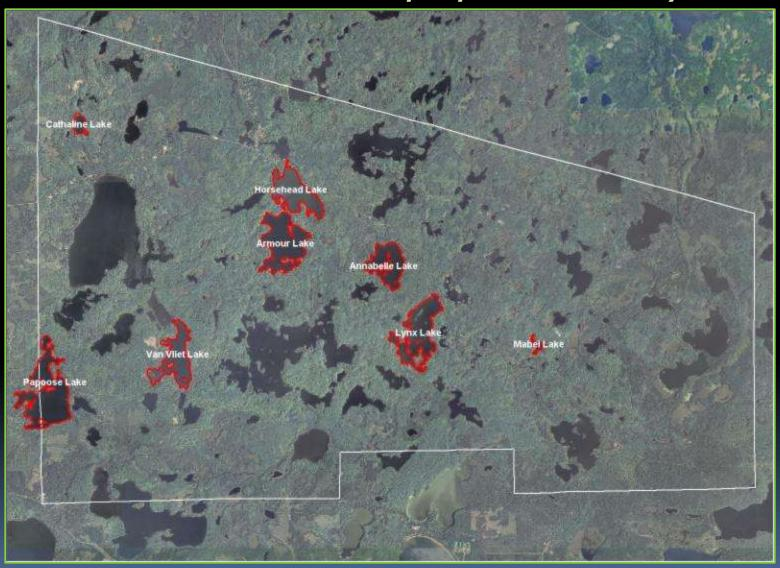


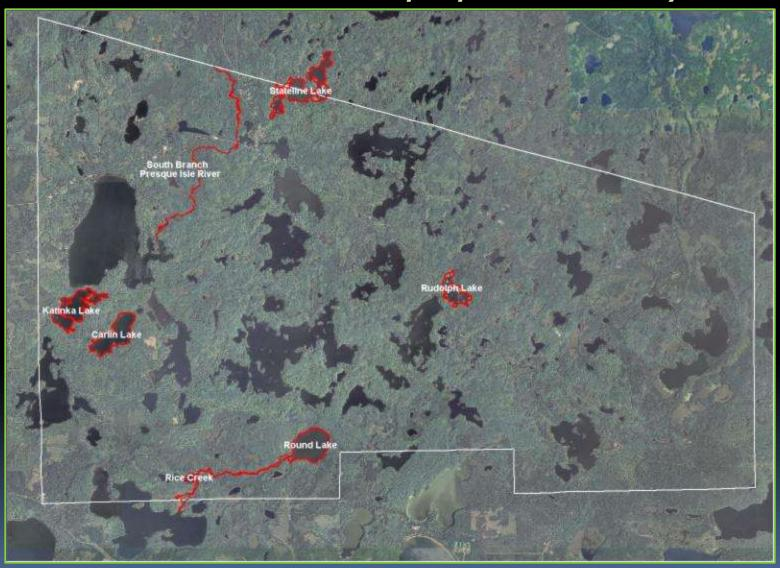
Aquatic Plant Surveys

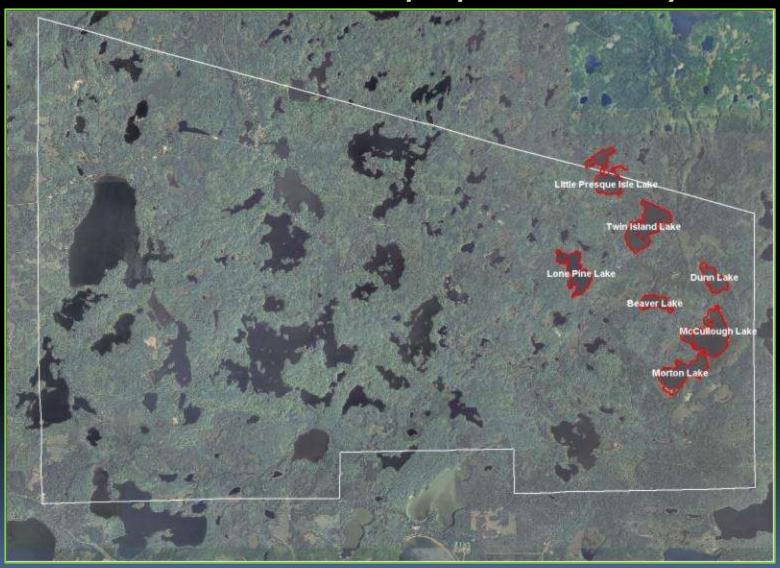
Point-intercept surveys

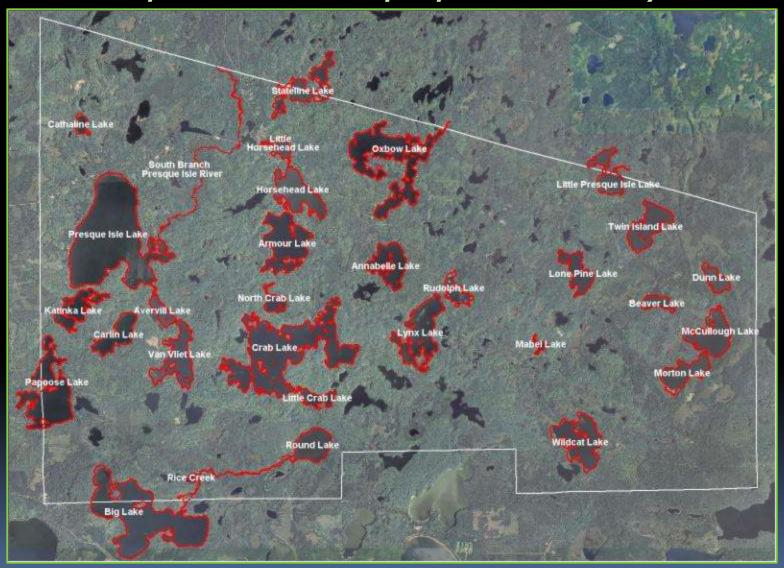













- No AIS plants
 have been found in
 lakes so far
 surveyed
- A single purple loosestrife plant was found on Rice Creek in 2010



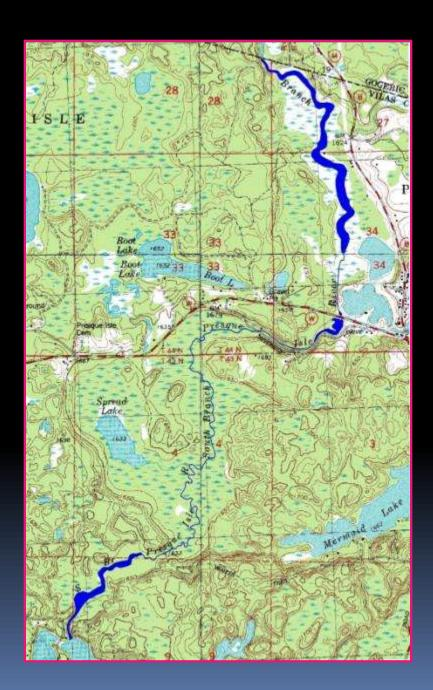






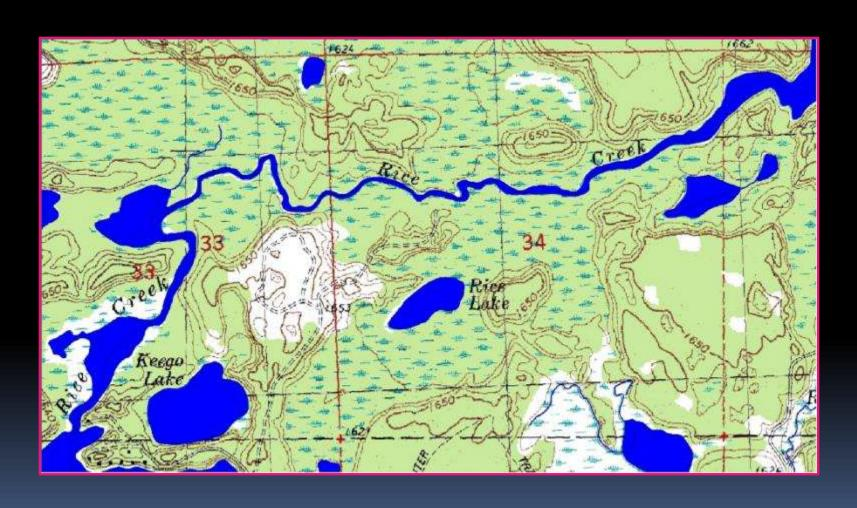
Point-Intercept Plant Surveys - Streams





Point-Intercept
Plant Surveys —
South Branch
Presque Isle River

Point-Intercept Plant Surveys – Rice Creek







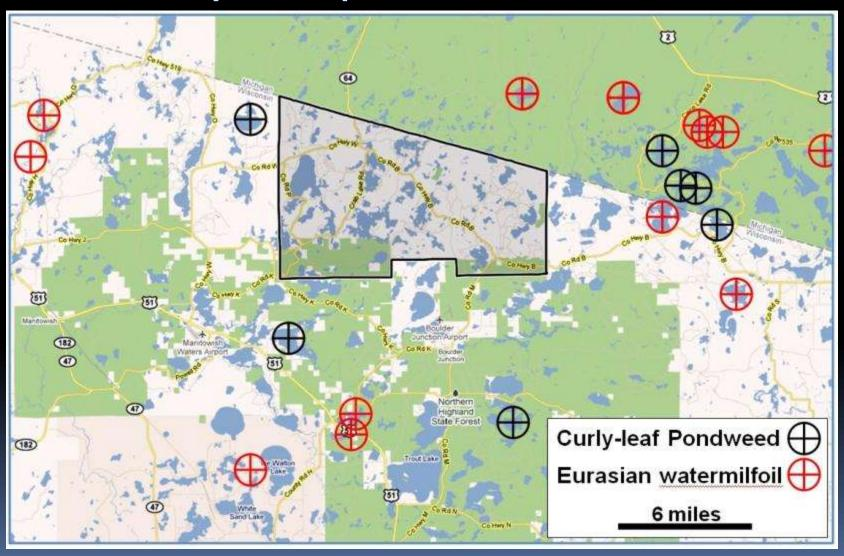
Wilderness Waters Program

Waterscape-wide Planning

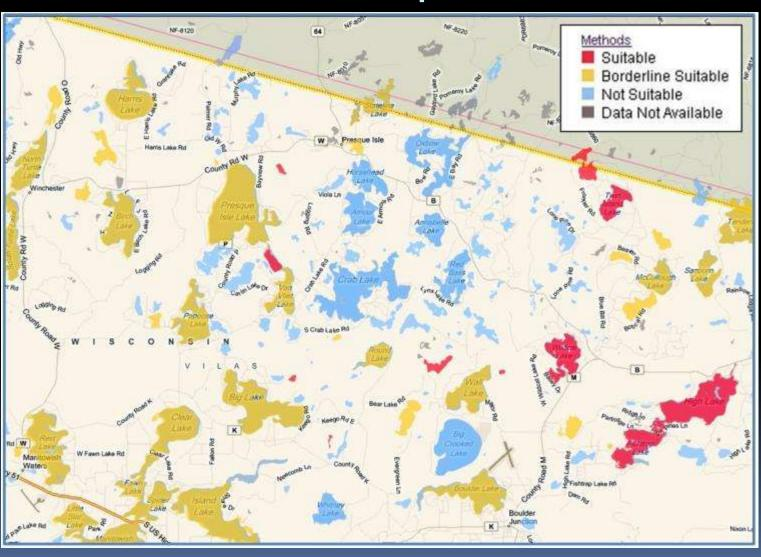
Initiation in 2009

A principal goal is to systematically integrate lake monitoring and management efforts of the PITLC into a single Presque Isle Wilderness Waters Program.

Proximity of Aquatic Invasive Plants



Potential for other Aquatic Invasives




Advantages of waterscape-wide planning:

- (1) Distribution of volunteer hours
- (2) Reduces redundancy in education
- (3) Better communication
- (4) Manage project life-cycle issues
- (5) Greater opportunity-efficiency
- (6) All water bodies viewed as an interacting suite of ecosystems

Wilderness Waters Program has ambitious work in 2010 and 2011:

- (1) Aquatic plant surveys
- (2) Summarize water quality information
- (3) Collect new water quality information
- (4) AP Reports & AP Management Plans
- (5) Waterscape Adaptive Management Plan
- (6) Education activities

Preparing for the arrival...



Protect what's best!!!

