Citizen Lake Monitoring Network

Lakes Convention April 2011 Laura Herman Brenda Nordin Jay Schiefelbein

Wisconsin's Lakes are Changing Faster than Ever:

Algae blooms (phosphorus pollution)

Destruction of shoreline habitat

Invading plants and animals







Differences Between CBCW & CLMN





- Protecting lake from AIS
- Preventing AIS from spreading to another lake
- Defined hours (high use periods)
- A lot of contact with public
- Monitoring along shoreline near landings

- Checking to see if AIS is in lake
- Some defined monitoring times (based upon AIS monitoring for)
- Minimal contact with public
- Monitoring along shorelines, beaches, shallow water areas, & deep water areas
- Casual observer vs True Monitor

Citizen Lake Monitoring Network

- 1986 126 volunteers collecting secchi data on 113 Lakes
- 1990 expansion 25 lakes for

Secchi, total phosphorus, chlorophyll, temperature and dissolved oxygen

1991 – 2005

Secchi, total phosphorus, chlorophyll, temperature, and dissolved oxygen with some regions having volunteers collect data on Aquatic Exotics

2006 - Statewide effort to monitor for Aquatic Invasives

- 2007 Statewide effort to have Trainers teach Secchi and AIS monitoring
- 2009 Additional AIS added

What can we help you do?

- Become familiar with common native aquatic plants & animals in your lake.
- Monitor for the more common nonnative aquatic invasive species that could get into your lake.
- Communicate findings from your lake monitoring efforts to others.

Why are we concerned about Aquatic Invasive Species?

- Negatively impact our water resources
 - Destroy, disrupt, or change natural habitat
 - Disrupt food chains
 - Out-compete and replace native plants and animals
 - Impact lake quality and water quality
 - Interfere with recreational use of lakes and rivers
- Nearly impossible to eradicate or remove once present creating a new, likely permanent & often expensive, course for management

Why conduct AIS monitoring?

- Protect your property value
- Protect your lake
- Cost savings catch the invasive species early and save money controlling that invasive
- Protect neighboring lakes
- •Because you can!!

Casual Observer vs Trained Monitor

Casual observer

- More general observer (simplified training)
- Do not follow protocols
- Volunteer selects species they monitor for
- Often do not do data entry
- Seldom report if they do <u>NOT</u> find AIS

• Examples -

Shoreline sweep Chain of Lakes volunteers Lake meeting presentations

Trained monitor

- More technical training (longer & more detailed)
- Monitoring follows standard monitoring protocols (meshes with DNR protocols)
- Volunteer selects species they monitor for
- Enter data into SWIMS
- Report if they do <u>NOT</u> find AIS

Manual components

- Contacts
- Section 1 Getting Started
- Sections 2-11 monitoring by Species
 - Overview of each species
 - ID tips
 - Monitoring protocols by species
 - Data entry
 - Herbarium labels & equipment building directions as needed
 - Reporting forms
- Section 12 monitoring for the native water-milfoil weevil

What other equipment/materials will I or might I need?

- A rake, either one or two sided, on a rope or on a pole.
- An underwater view scope
- Waders or hip boots
- Snorkeling gear
- A boat
- Crayfish traps, nets, zebra mussel substrate sampler, beetle rearing materials, weevil sampling gear
- Identification & information pamphlets

Setting up a monitoring team

- Designate a contact person
- Obtain a map
- Divide up the work
- •Report the findings

Contact person

- Coordinates monitoring
 - Makes sure entire lake is covered
 - •Checks on volunteers to see how monitoring is going
 - Vouchers plants
 - •Takes "suspect" plants in to LWCD, UWEX, or DNR
 - Complies data

Obtain Lake Maps

- •DNR
- •Fishing Hot Spots
- Bait Shops
- •Web sites

- Divide up the Work (examples)
- Have volunteers monitor 1-mile of shoreline
 - Shoreline Weed Action Team (SWAT)
- Have volunteers monitor specific species
- •Volunteers without boats can do beach monitoring or zebra mussel monitoring
- •Bring in Bait Dealers to "store" plants
- Maps for lake users to mark where they found suspect plants

Report Findings

- Let people know what your results are
 - Newsletters
 - News articles
 - County Land & Water Conservation Dept.
 - •DNR, UWEX, GLIFWC
 - •Surface Water Inventory Management System (SWIMS)


When to monitor

- Native plants June through August
- •Eurasian water-milfoil May through October
- Curly-leaf pondweed May through July
- Purple Loosestrife July and August
- Rusty crayfish June through August
- •Zebra mussels Ice out to ice on
- •Mystery snails Ice out to ice on
- Waterfleas June through September
- •Freshwater jellyfish Aug. through Sept.
- Hydrilla May through October
- New Zealand mudsnail Ice out to ice on

Where to look

- Beaches
- Launches
- •Marinas
- •Camps
- High use private landings
- Inlets
- •Entire Lake

Eurasian Water-milfoil



Exotic Eurasian Water-milfoil

- 11 Native Species of Water-milfoil in USA
- 7 Native Species of Water-milfoil in WI

- EWM Native to Asia and Europe
- EWM Arrived in US in 1942 & WI in 1960s

Out Competing Native Plants

- Reproduces by seeds, runners & fragmentation
- Begins to grow at colder temperatures and lower light levels
- Possesses canopy growth pattern
- Not susceptible to native pathogens





EWM

- •Early spring late fall
- •Fast grower
- •Up to 20 feet tall
- •Distance between whorls
- •Lower leaflets same length
- •12-21 leaflet pairs
- •Pink coloring at tip
- •NO WINTER BUDS







Eurasia watermilfoil will form monoculture stands. Plants can be 20 feet tall

AUTOFRAGMENTATI ON

UGA1624031







Native milfoils form turions



Northern watermilfoil on left

Eurasian watermilfoil on right

Eurasian Water-milfoil Little Saint Germain Lake June 30, 2003

Advantageous roots

This sample was found free floating



Map the milfoil beds.

•Is it an isolated bed?

•Is it over the entire lake

2008 – Pilot study Refined & statewide in 2009 Eurasian water-milfoil Weevil Monitoring *Euhrychiopsis lecontei*

- Weevils are native to the US
- Weevils eat native watermilfoils but prefer EWM
- They may produce several generations in a season
- Weaken EWM growth and vigor, often causing it to collapse in the lake
- Overwinter in undisturbed shorelines.







Curly-leaf Pondweed





Curly-leaf seeds and turions





Loosestrife Watch Program

Where to Look


- Roads
- Hiking trails
- Lake Shore
- Streams


Raising Galerucella Beetles











Host plant roots are dug up and planted in pots. Pots are covered in netting to protect the loosestrife beetles from predators. **Beetles are added** once the plants reach 2 feet tall.



Beetle larvae damage on host plant



Rusty Crayfish

Impacts from Rusties

- Destroy native plant beds
- Eat fish eggs and macroinvertebrates
- Outcompete native crayfish
- Hybridize with native crayfish
- Really hard on native snails especially if the lake has the non-native Chinese mystery snails.

Regulations When Collecting Crayfish

- •Fishing License or Small Game License
- Cannot have fishing gear
- •Traps
 - Trap dimensions length and width
 - Opening size
- Netting
 - Net size
 - Have to be lifted vertically









Lagga on the left and zebra mussel on the right. The the round hinge edge on the Quagga as mpared to the flat hinge area on the zebra mussel.




Quagga mussel on the left and zebra mussel on the right.













Staff monitoring for zebra mussel veligers

Banded, brown and Chinese mystery snails (brown mystery snail is native to Wisconsin)




Inches

Brown Mystery Snail – Native to Wisconsin



Adults rarely reach
1.5 inches in height
No bands
Have hard
operculum



Chinese Mystery Snail

•Adults are over 1.5 inches in height

- •No bands
- •Have hard operculum



Banded Mystery Snail

Adults are up to 1.5 inches in height
bands
Have hard operculum

Spiny and Fishhook waterfleas



Size comparison of native zooplankton and spiny waterflea

Freshwater jellyfish

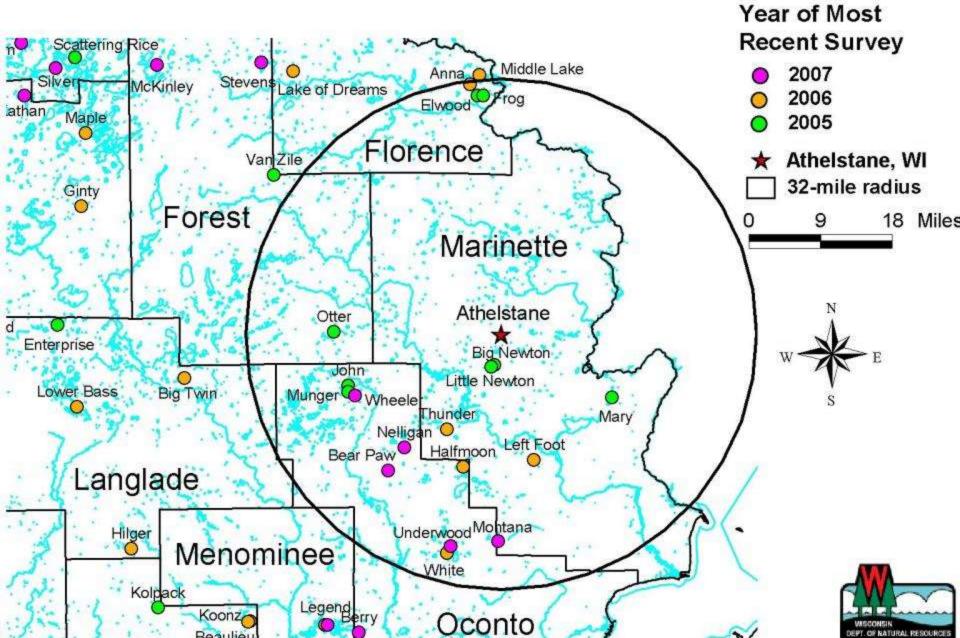


Wisconsin's Success Story! HYDRILLA VERTICILLATA





Point-Intercept Surveys Northeast Wisconsin, 2005-2007







3

Hydrilla verticillata turions Photo by David Sutton Copyright 1997 University of Florida

6

5



Hydrilla turions showing scale

Hydrilla specimen is a preserved specimen – that is why it is so pale.



Hydrilla showing whorls



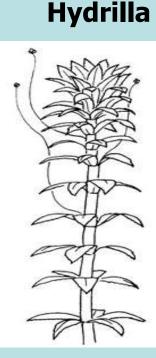
Hydrilla above is from the pond in Marinette 2007

Marinette Pond Hydrilla 2006

Marinette Pond 2007 (same location)

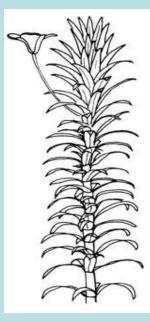
Detection in Upper Midwest will be difficult

Commonly mistaken for elodea. Brazilian elodea "egeria" in MN a look alike Key is 5 + whorls and spines. Not a vigorous looking plant , initially. Nut like tubers are only hydrilla



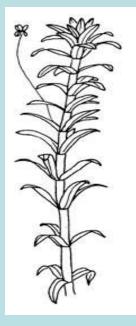


Egeria





Elodea











Upper left: Hydrilla Above: Brazilian waterweed (Egeria) Left: Elodea Canadensis



New Zealand mudsnail

•St Louis River harbor (Duluth Superior Harbor) and near Milwaukee

- •Densities up to 500,000 / meter²
- Asexual reproduction
- •Wide tolerance range
 - •Brackish to fresh waters
 - •Lives in estuaries, lakes, rivers & streams
 - •Tolerates waters with high & low calcium
 - •Found on soft and firm substrates
 - Inhabits turbid and clear waters
 - •Tolerates water from 32° to 80° F
 - Does well in eutrophic waters



New Zealand Mudsnail

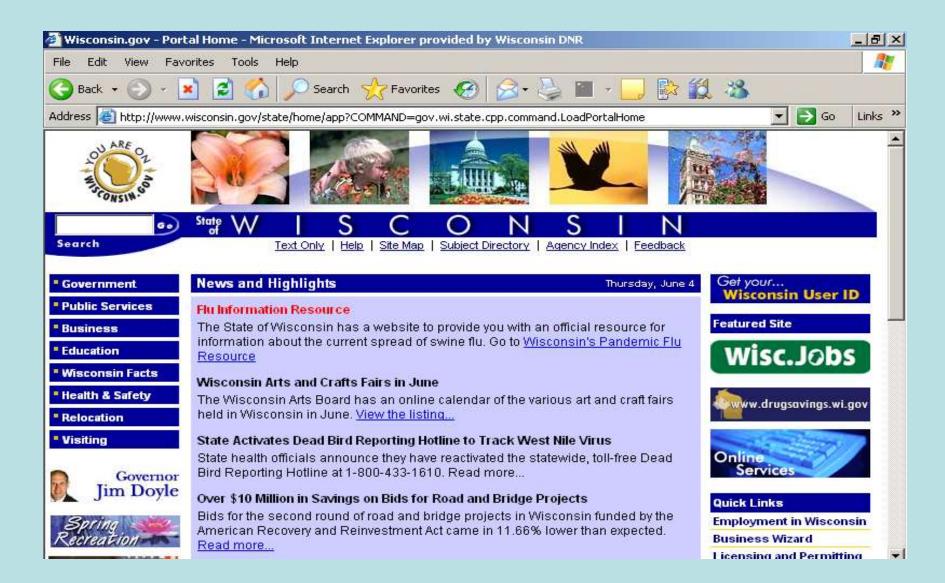
- •1/10 to $\frac{1}{4}$ inch high
- •Operculum present
- •Light to dark brown
- •Cone shaped shell with 5-6 whorls
- •Raised carina (keel) on whorls



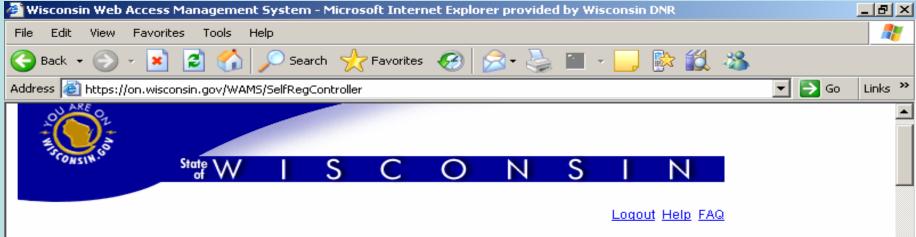
Carina -



Tailor the program for the volunteers.



🖉 Wisconsin Web Access Management System - Microsoft Internet Explorer provided by Wisconsin DNR		_ 8 ×
File Edit View Favorites Tools Help		a a a a a a a a a a a a a a a a a a a
😋 Back 🝷 🕘 🖌 📓 🐔 🔎 Search 🤸 Favorites 🥝 😒 ד 🌺 🖀 🖉 🖓 🔛 😵		
Address 🕘 https://on.wisconsin.gov/WAMS/home	💌 🄁 Go	Links »
When access to information or services is restricted, to protect your privacy or the privacy of others, you will be asked to provide a Wisconsin User ID and password. Your Wisconsin User ID and password verifies your identity so that we can provide you with access to your information and services and prevent access by unauthorized individuals. Please note that only certain types of information will be stored in your user profile, as described in the <u>User Acceptance Agreement.</u> Your user profile will never collect or contain information about you, such as your driving history, tax information, unemployment		
compensation or vehicle registrations.		
Self-Registration (Request a Wisconsin User ID and Password.)		
Self-Registration allows you to create your personal Wisconsin Login Account. This is your key to doing secure business with the State of Wisconsin over the Internet. This account belongs to you. It does not belong to your current employer. Note: You must provide a valid, unique e-mail address to self-register for a Wisconsin Login Account. Correspondence regarding your Wisconsin User ID, password or other information about your Wisconsin Login Account will be sent to this e-mail address.		
Profile Management		
Profile Management allows you to change your account information, e-mail address, password and other information.		
Logout (Terminate your account session.)		
1		-



Self-Registration

Welcome to the State of Wisconsin's self-registration process. Self-Registration allows you to create your personal Wisconsin Login Account. This is your key to doing secure business with the State of Wisconsin over the Internet.

OVERVIEW

The self-registration process consists of two parts:

Important!: We highly recommend that you complete Parts One and Two at the same time. You **must** complete Part Two within four (4) days of requesting the account or you will have to begin the self-registration process again.

• Part One: Requesting a Wisconsin User ID and Password

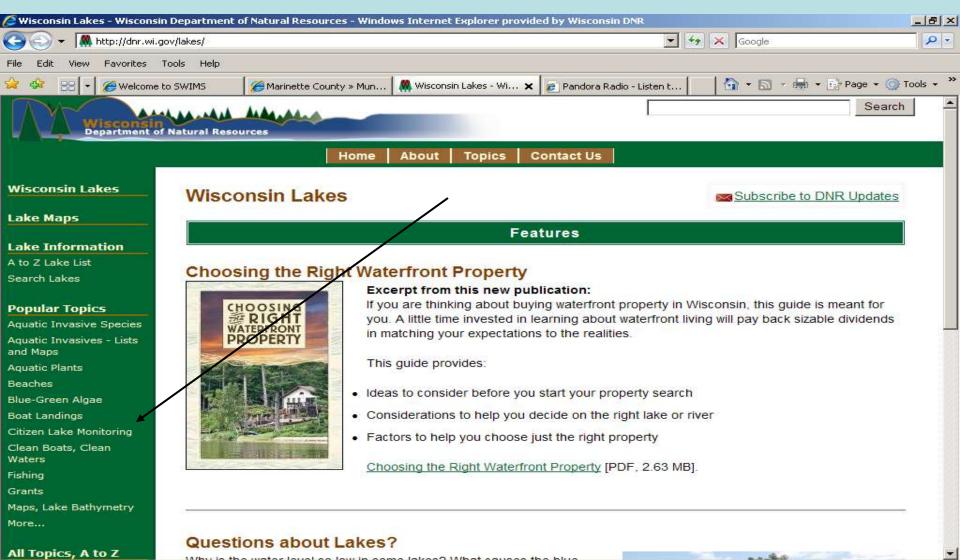
In Part One, you will submit your contact and account information. You will be sent a

🖉 Wisconsin Web Access Management Syste	em - Microsoft Internet Explorer provided by Wisconsin DNR	_ 8
File Edit View Favorites Tools Help		
🚱 Back 👻 🕗 - 💌 😰 🏠 🔎 s	Search 🥎 Favorites 🧭 🔝 😪 🔛 🚽 🔛 🔯 🚳	
Address 🗃 https://on.wisconsin.gov/WAMS/SelfR	tegController	💌 🌛 Go 🛛 Links
	Logout Help FAQ	
Self-Registratio	on	
* Indicates Required Fi	eld	
Profile Informati	on	
First Name	*	
Middle Initial		
Last Name	*	
Suffix	💌 e.g., JR, SR, I, II, III	
E-Mail	* e.g., usemame@host.domain	
Phone #		
	If you provide address information it must be complete and correct. A United States Postal Service data base is used to verify each address.	
	Home Residence Address	
Street		
Unit Number		
City		

Authorize Your Account

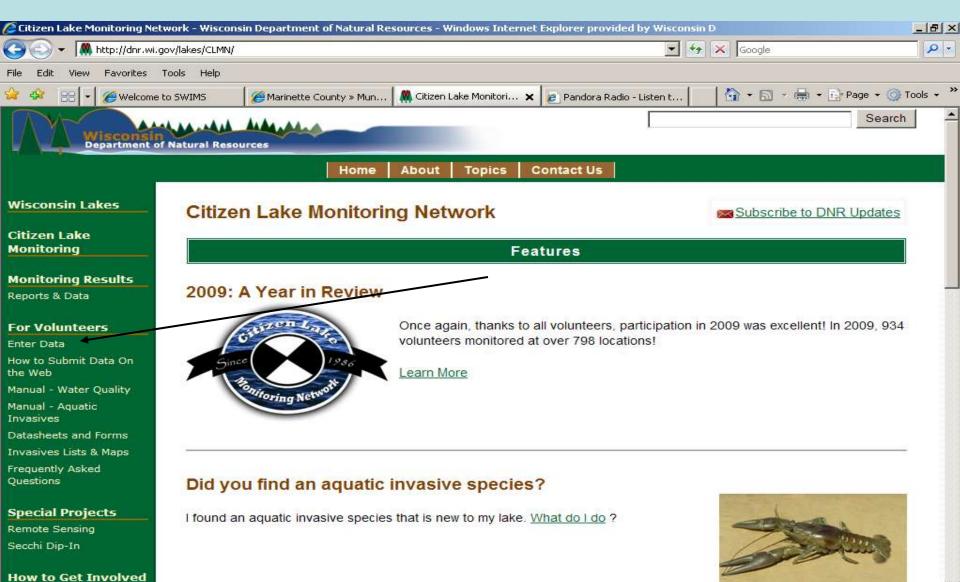
- After you have created your user name and password:
 - Email the username to Jen Filbert (Jennifer.Filbert@wisconsin.gov)
 - She will activate your account
- Personal Information??

How Do I find SWIMS?? http://dnr.wi.gov/lakes/



Why is the water level on low in some lekeed What source the blue

Directions to SWIMS

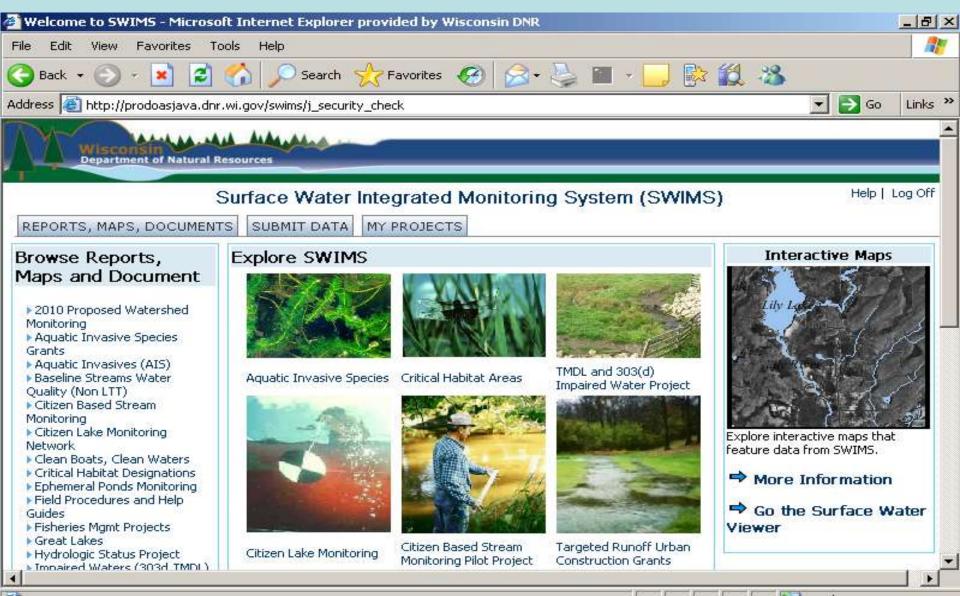


SWIMS Location:

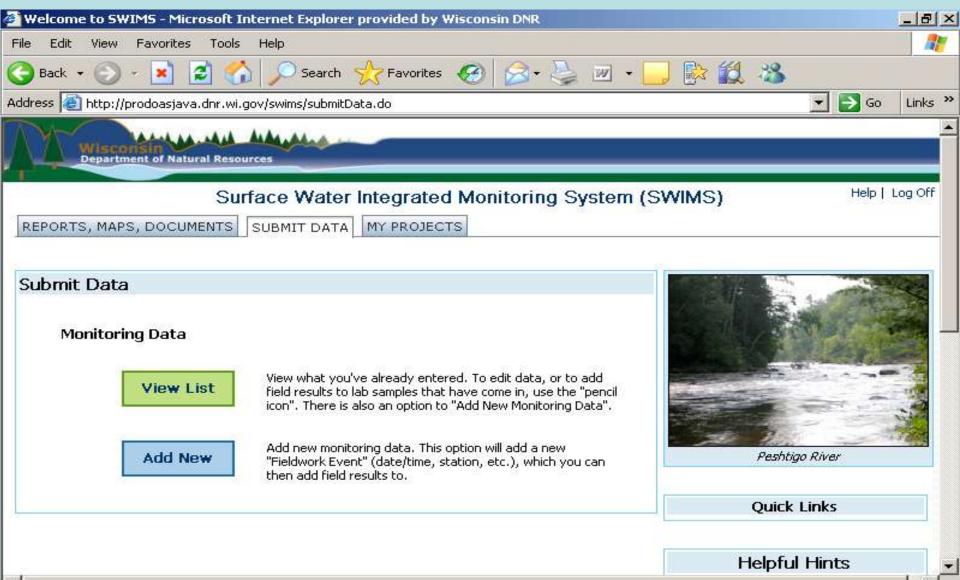
http://prodoasjava.dnr.wi.gov/swims/submitData.do

🚽 🕗 🔻 🙋 http://prodoasjava.dnr.wi.gov/	/swims/submitData.do			- +,	X Google
e Edit View Favorites Tools Help					
🚱 🖂 🔸 🌽 Sign Out	Marinette County » Mun	C Welcome to SWIMS	×	😰 Pandora Radio - Listen t	🛛 🏠 * 🖾 * 📾 * 🔂 Page * 🥥 Too
Wisconsin Department of Natural Resources					
Surfa	ce Water Integrated I	Monitoring System	m (S)	WIMS)	L
Welcome to SWIMS e Surface Water tegrated Monitoring stem (SWIMS) is a new ater division data stem designed to sure that staff and anagement have access		24		Enter your User ID and Password User ID Password	to sign in
nopement nave access ter, sediment and vatic invasives data in accessible format.				DNR Staff: Log in with your Oracle ID and Pa	assword
ain access, please tact: IIMS File Managers:				Volunteers and Others: Our log-in screen has changed. L above.	og in with your Wisconsin User ID and Passwor
nifer Filbert: Lakes	A Traces	No.		Forgot your password? How to get a Wisconsin User ID a	and Password
diment ater Division sconsin Department of itural Resources VIMS Intranet					

SWIMS Data Entry



SWIMS Data Entry



🚰 Enter Monitoring Data - Microsoft Internet Explorer provided by Wisconsin DNR	_ & ×
File Edit View Favorites Tools Help	
😋 Back 🝷 💮 🖌 🗾 🛃 🏠 🔎 Search 🤸 Favorites 🥝 🔗 🎍 🔟 🝷 📴 🗱 🎎 🦀	
Address 🗃 http://prodoasjava.dnr.wi.gov/swims/createDynamicForm.do	💌 🌛 Go 🛛 Links 🌺
Surface Water Integrated Monitoring System (SWIMS)	Help Log Off 🔺
REPORTS, MAPS, DOCUMENTS SUBMIT DATA MY PROJECTS	
Home -> Enter Monitoring Data Fields denoted with an asterisk (*) are REQUIRED.	
Project * Clean Boats, Clean Waters on Lake Wingra Selected Clean Boats, Clean Waters on L	.ake Wingra
Data Collectors * Clean Aquatic Invasives Monitoring - Lake Wingra Collectors * Carry Lupulina	
Station * 10017820, Lake Wingra - Lake Wingra Access 💌 Show Map Selected Station:	ess
Start Date * Select Date	
Form * VVatercraft Inspection Report (Revised 6/2008)	
Optional Fields	
I want to enter latitude and longitude on the next page (optional)	
End Date Select Date	
Time 💌	
Comments	
Fill in the weather here, lake or streamside observations, wildlife spotted, names of additional helpers etc	
Next	_

Fieldwork Event and Result Form - Mici	rosoft Internet Explorer provided by Wisc	onsin DNR		_ 8 ×
File Edit View Favorites Tools Help	•			.
😋 Back 🝷 🕥 🖌 💌 😰 🏠 🎾	🔍 Search 🦙 Favorites 🛛 🧐 😪 🗸	🍃 🗷 • 🛄 除 🕯	🗶 🦓	
Address 🧃 http://prodoasjava.dnr.wi.gov/sw	ims/generateDynamicFormItems.do?fieldworkId=	=29561686&sampleHeaderIc	l=29561688&f 💌 🔁 Go	Links »
Surface	Water Integrated Monitoring	System (SWIMS)	Help	Log Off 🔺
REPORTS, MAPS, DOCUMENTS SUB	MIT DATA MY PROJECTS			
Home -> Fieldwork Event and Result For Fields denoted with an asterisk (*) are REQUIN Fieldwork event data can be corrected later af Project You Are Entering Data For: Start D	orm RED. iter submitting parameter results below. t: Citizen Aquatic Invasives Mon Date Time: 06/04/2009	itoring - Lake Wingra	Save and Edit Hea	der
Station Aquatic Invasives Presence/Absence R				_
· · · · · · · · · · · · · · · · · · ·	Parameter	Result	Units	Metho
Time Spent	Total Paid Hours Spent		HOURS	
	Total Volunteer Hours Spent		HOURS	
Did you monitor	In May?	No 💌		
	In June?	Yes 💌		
	In July?			
	In August?			
	All Beaches and Boat Landings?	Frequently/Yes 💌		
	Perimeter of Whole Lake?	Not Often/No		
	Docks or piers?	Some of the Time 💌		
	Other locations			
Did you	Walk along the shoreline?			- L L L

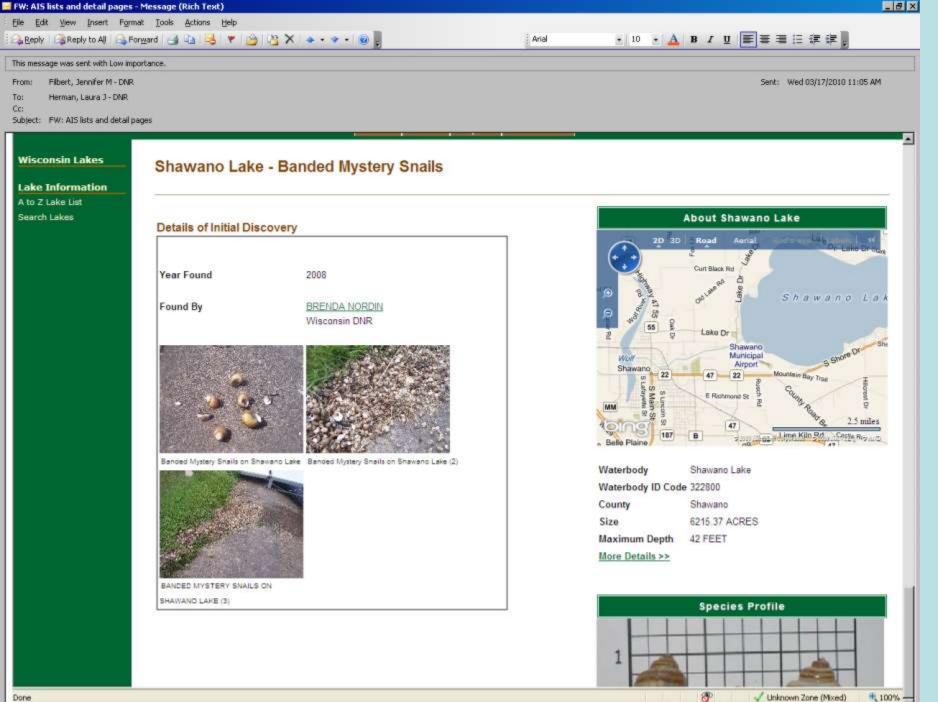
Fieldwork Event and Result Form - Mig	crosoft Internet Explorer provided by Wisc	consin DNR	_ 8 ×
File Edit View Favorites Tools Help			1
😋 Back 👻 🕤 🖌 🚺	🔎 Search 🛛 👷 Favorites 🛛 🧐 🔗 🗸 🏅	🎍 📨 🕘 除 🎎 🦓	
Address 🚳 http://prodoasjava.dnr.wi.gov/sv	wims/generateDynamicFormItems.do?fieldworkId=	=29561686&sampleHeaderId=29561688&f 🛨 🔁 Go	Links »
Did you	Walk along the shoreline?		
	Observe entire shallow water area?		
	Use rake to extract plant samples?		
	Check underwater solid surfaces?		
	Other ways of observing		
Did you find	Banded Mystery Snail?	Didn't Look For 💌	
	Chinese Mystery Snail?	No	
	Curly-leaf Pondweed?	Yes	
	Eurasian Water-Milfoil?		
	Fishhook Waterflea?		
	Freshwater Jellyfish?		
	Purple Loosestrife?		
	Rusty Crayfish?		
	Spiny Waterflea?		
	Zebra Mussels?		
	Other?		
	If yes, list other invasives found		
Save and Enter Another Date	Save and Return to List	<u>r</u> r	

ъI

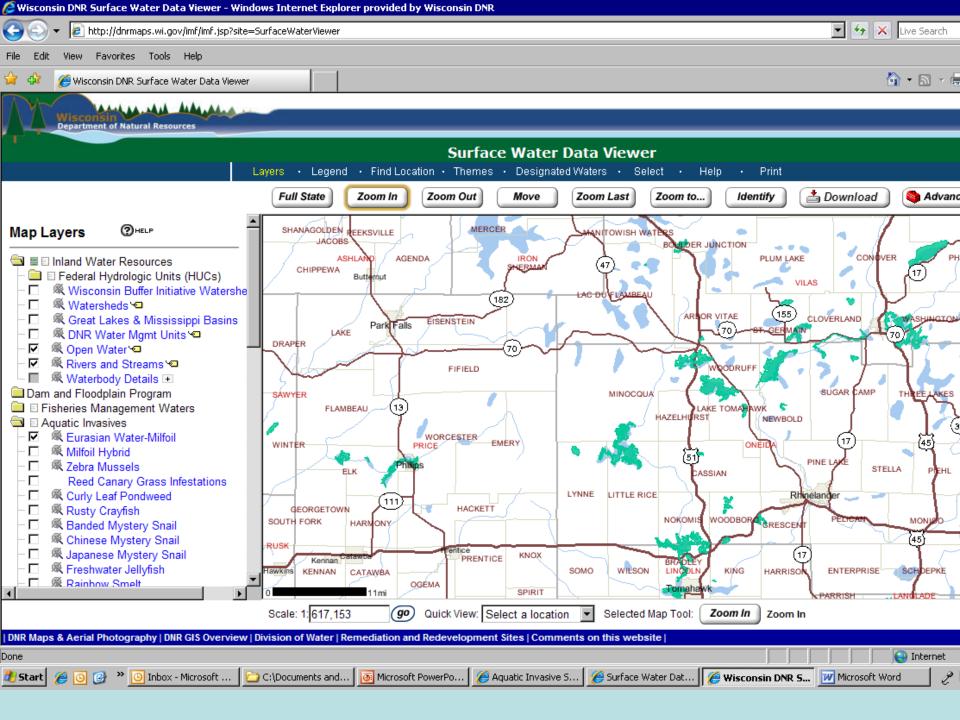
🕘 Welcom	ne to	SWIN	MS - Microsoft Internet	Explorer provided by	Wisconsin DNR			_	8×
File Edit	: Vie	W F	Favorites Tools Help						2
승 Back	- (•	💌 💈 🟠 🔎	Search 🛛 🔶 Favorites	· 🙆 😒 -	- 🖃 🍓	📙 🕅 🎎 🦓		
Address 🧧	🛐 http	p://pro	odoasjava.dnr.wi.gov/swims	s/postDynamicFormItems	s.do			💌 🄁 Go 🛛 Li	inks »
ĄА	Wi: Depa	icon irtmer	sin nt of Natural Resources						
			Surface \	Water Integrate	d Monitorin	g System	(SWIMS)	Help Log	Off
REPORT	гs, м	APS,				-	-		
er		ed, ī	g Data you recently updated, or helped		Previous 1-9	9 of 9 Next	Start Date Desc 💌	Add Monitoring Data 🕮	
			Fieldwork Start	Project	Data Collectors	Status	Station ID	Station Name	
م ا	, с	ø	06/04/2009	Citizen Aquatic Invasives Monitoring - Lake Wingra	Carry Lupulina	COMPLETE	10001210	Lake Wingra	
م	, c	P	04/02/2009 01:00 PM	Clean Boats, Clean Waters on Lake Wingra	Carry Lupulina	COMPLETE	10017820	Lake Wingra - Lake Wingra Access	
م ر	<u>,</u> с	di kana sa kana	04/01/2009	Citizen Aquatic Invasives Monitoring - Lake Wingra	Carry Lupulina	COMPLETE	10001210	Lake Wingra	
				Clean Boats, Clean	Corro			Lake Wingra -	-

Changes on the web and future invasives

- Jen and the data management crew are always trying to make things easier.
 - Easier reports
 - Easier mapping
 - Easier distribution lists



Done



• Im nttp://anr.wi.go • Im nttp://anr.wi	ov/lakes/invasives/AISLists.aspx?species=EWM			💌 😽 🗙 Live Search	
Edit View Favorites T	ools Help				
🕸 🛛 👭 Aquatic Invasive Sp	pecies - Eurasian Water-Milfoil			🗿 • 🗟 • 1	🖶 🔹 🔂 Page 👻 🍥
Wisconsin	Natural Resources	About Topics C	ontact Us		
isconsin Lakes	Lakes and Rivers With Euras	sian Water-Milfoil			
ake Maps ake Information to Z Lake List earch Lakes	View <u>Statewide</u> Data or Select Another Loca Statewide	tion:			
ke Trails	Total Locations: 564				
	Total Locations: 564 Total Lakes and Rivers: 540 * <u>By County</u> By Waterbody <u>By Species By</u> Waterbody	Year Open In Excel Waterbody ID Code (WBIC)	County	Year First Found	Details
e Trails pular Topics Jatic Invasive Species Jatic Invasives - Lists I Maps	Total Lakes and Rivers: 540 * By County By Waterbody <u>By Species By</u>	Waterbody ID	County	Year First Found	Details Details
e Trails pular Topics atic Invasive Species atic Invasives - Lists Maps atic Plants	Total Lakes and Rivers: 540 * <u>By County</u> By Waterbody <u>By Species By</u> Waterbody	Waterbody ID Code (WBIC)	-		
e Trails pular Topics atic Invasive Species atic Invasives - Lists Maps atic Plants ches	Total Lakes and Rivers: 540 * <u>By County</u> By Waterbody <u>By Species By</u> Waterbody Alaska Lake, East	Waterbody ID Code (WBIC) 94200	Kewaunee	1993	<u>Details</u>
e Trails pular Topics Natic Invasive Species Natic Invasives - Lists Maps Natic Plants Notes e-Green Algae Nat Landings	Total Lakes and Rivers: 540 * <u>By County</u> By Waterbody <u>By Species By</u> <u>Waterbody</u> Alaska Lake, East Alaska Lake, West	Waterbody ID Code (WBIC) 94200 94300 94300	Kewaunee Kewaunee	1993 1993	<u>Details</u> <u>Details</u>
e Trails pular Topics Jatic Invasive Species Jatic Invasives - Lists I Maps Jatic Plants Jaches e-Green Algae at Landings zen Lake Monitoring	Total Lakes and Rivers: 540 * By County By Waterbody <u>By Species By</u> Waterbody Alaska Lake, East Alaska Lake, West Alder Pond (T10N, R7E, S34)	Waterbody ID Code (WBIC) 94200 94300 94300 967300	Kewaunee Kewaunee Columbia	1993 1993 1993 1973	<u>Details</u> Details Details
ce Trails pular Topics uatic Invasive Species uatic Invasives - Lists	Total Lakes and Rivers: 540 * By County By Waterbody By Species By Waterbody Alaska Lake, East Alaska Lake, West Alder Pond (T10N, R7E, S34) Allenton Marsh	Waterbody ID Code (WBIC) 94200 94300 967300 3000225	Kewaunee Kewaunee Columbia Washington	1993 1993 1973 1985 2009	Details Details Details Details
e Trails pular Topics atic Invasive Species atic Invasives - Lists Maps atic Plants ches e-Green Algae t Landings zen Lake Monitoring an Boats, Clean ters	Total Lakes and Rivers: 540 * By County By Waterbody By Species By Waterbody Alaska Lake, East Alaska Lake, West Alder Pond (T10N, R7E, S34) Allenton Marsh Archibald Lake	Waterbody ID Code (WBIC) 94200 94300 967300 3000225 417400	Kewaunee Kewaunee Columbia Washington Oconto	1993 1993 1973 1985 2009	Details Details Details Details Details
e Trails pular Topics Natic Invasive Species Naps Naps Natic Plants Notes e-Green Algae It Landings zen Lake Monitoring an Boats, Clean Ners ical Habitat	Total Lakes and Rivers: 540 * By County By Waterbody By Species By Waterbody Alaska Lake, East Alaska Lake, West Alder Pond (T10N, R7E, S34) Allenton Marsh Archibald Lake Arkdale Lake (Millpond)	Waterbody ID Code (WBIC) 94200 94300 967300 3000225 417400 1374300	Kewaunee Kewaunee Columbia Washington Oconto Adams	1993 1993 1993 1973 1985 2009 1994	Details Details Details Details Details Details Details
e Trails Dular Topics atic Invasive Species atic Invasives - Lists Maps atic Plants ches e-Green Algae t Landings ten Lake Monitoring an Boats, Clean ers ical Habitat ignations	Total Lakes and Rivers: 540 * By County By Waterbody By Species By Waterbody Alaska Lake, East Alaska Lake, West Alder Pond (T10N, R7E, S34) Allenton Marsh Archibald Lake Arkdale Lake (Millpond) Army Lake (East Troy)	Waterbody ID Code (WBIC) 94200 94300 967300 3000225 417400 1374300 740200	Kewaunee Kewaunee Columbia Washington Oconto Adams Walworth	1993 1993 1993 1973 1985 2009 1994 1995	Details Details Details Details Details Details Details Details
e Trails Dular Topics atic Invasive Species atic Invasives - Lists Maps atic Plants ches e-Green Algae t Landings ten Lake Monitoring an Boats, Clean ers ical Habitat ignations ing nts	Total Lakes and Rivers: 540 * By County By Waterbody By Species By Waterbody Alaska Lake, East Alaska Lake, West Alder Pond (T10N, R7E, S34) Allenton Marsh Archibald Lake Arkdale Lake (Millpond) Army Lake (East Troy) Arrowhead Lake Arrowhead Lake (Manchester)	Waterbody ID Code (WBIC) 94200 94300 967300 3000225 417400 1374300 740200 1541500	Kewaunee Kewaunee Columbia Washington Oconto Adams Walworth Vilas	1993 1993 1973 1973 1985 2009 1994 1995 2005	Details Details Details Details Details Details Details Details Details
e Trails pular Topics Jatic Invasive Species Jatic Invasives - Lists I Maps Jatic Plants aches e-Green Algae at Landings zen Lake Monitoring an Boats, Clean	Total Lakes and Rivers: 540 * By County By Waterbody By Species By Waterbody Alaska Lake, East Alaska Lake, West Alder Pond (T10N, R7E, S34) Allenton Marsh Archibald Lake Arkdale Lake (Millpond) Army Lake (East Troy) Arrowhead Lake	Waterbody ID Code (WBIC) 94200 94300 967300 3000225 417400 1374300 740200 1541500 1377700	Kewaunee Kewaunee Columbia Washington Oconto Adams Walworth Vilas Adams	1993 1993 1973 1973 1985 2009 1994 1995 2005 2005 1992	Details

d

Data entry pilot (2011?)

I-Phone & Palm pilot technology

Pros

•Uses the infrastructure we have set up in SWIMS (security, etc.)

•Can avoid programming for specific brands of phones

•Would automatically work for all of our data entry forms (Secchi, AIS, River monitoring, Loons, etc).

•Cost to develop would be minimal

Cons

Would require user to have

- phone/PDA with a Data Plan & Access to a 3G network or Wi-Fi
- •3G coverage will be more widely available & more folks will have the phones by the time we have pilot complete
- •Sometimes a 3G network would NOT be accessible @ a landing. Inspector would have to resort to paper/entering the data later

•A phone & data plan costs money.

Any Interest?

Newer Invasives to Wisconsin

- Red Swamp Crayfish
- Brazilian Waterweed
- Yellow Floating Heart

Red Swamp Crayfish

- Dark red in color (a genetic mutation may turn the body and/or claws blue)
- Raised bright red spots covering the body and claws
- Black wedge-shaped stripe on the top of the abdomen
- Vary in length from 2 to 5 inches.
- Prefer marshes, swamps, ponds and slow moving rivers and streams, but have become established in lakes. They are tolerant of fluctuating water levels and can survive long dry spells by remaining in burrows or crawling over land to other water sources.
- Mate in autumn and lay eggs in spring to early summer.
- The number of eggs varies with the size of the female, (as many as 650 eggs at a time).
- Distribution in Wisconsin in 2009 ponds in German Town, Washington Co. and City of Kenosha, Kenosha Co.



Brazilian Waterweed

- Stems can reach 15 feet in length.
- Leaves arranged in whorls of 4-6 leaves. Leaves are ³/₄ 2 inches long & serrated.
- Leaves are attached directly to the stem. and often curve downwards.
- Adventitious roots are freely produced on the stem.
- Plant Reproduces by stolons & stem fragments.
- Plant forms dense mats. <u>It can out compete Eurasian water milfoil</u>.
- Look-alikes: hydrilla (AIS) and our native waterweeds (Elodea canadensis & Elodea nuttallii)
- Brazilian waterweed, a top selling aquarium and pond plant, is often sold under the name Anacharis and is also known as Brazilian elodea or "oxygenating plant". It is believed to have been introduced in the United States by the aquarium trade.

Found in one pond in Portage Co.



Yellow Floating-Heart

- Circular to slightly heart shaped floating leaves are 1-6" in diameter. Leaf edges are slight wavy or scalloped
- Leaves are green to yellow-green above, and are often purple underside
- Yellow flowers arise above the water surface
- The fruit is a ½-1" beaked capsule that contains many flat, seeds with winged margins (which help with floatation and attachment to avian vectors)
- Prefers slow moving rivers, lakes, reservoirs and ponds, but can also grow in damp mud, swamps and wetlands.
- Look-a-likes water lilies, Spadderdock and Watershield
- Yellow-floating heart is a popular water garden plant. In areas where it has been introduced, it has often become the dominant plant species.
- Yellow-floating heart is very difficult to control due to its ability to form a new plant from rhizomes, stolons, separated leaves, or seeds.

