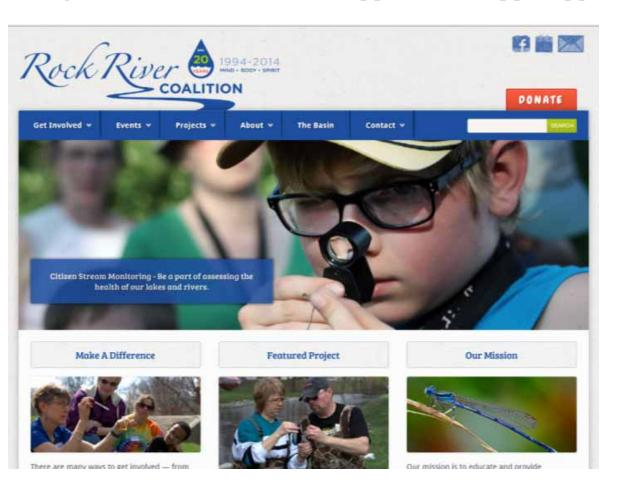
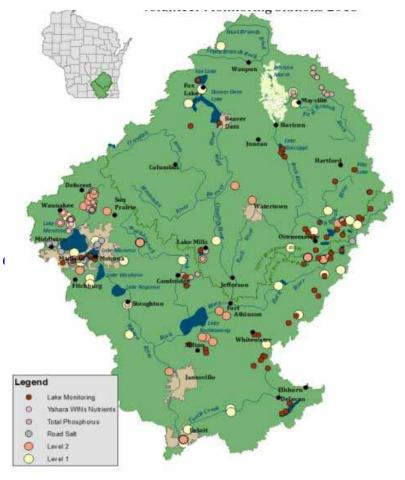


Partnering for Clean Streams: Citizens Based Stream Monitoring and the Yahara WINs Adaptive Management Program

NANCY SHEEHAN, PROGRAM COORDINATOR, VOLUNTEER STREAM MONITORING, THE ROCK RIVER COALITION PATRICIA CICERO, WATER SPECIALIST, JEFFERSON COUNTY

OUR MISSION AND WHERE WE WORK





OUR PROGRAMS

- □ Volunteer Stream Monitoring Program
- ☐ Testing the Waters event in May 2016
- □ Chapters fostering local resource groups
- □ Education newsletter, forums, etc.

OUR FUNDING STRUCTURE

- Member Contributions and Donations
- □ Grants





OUR GOAL

To improve stream and river health through our citizen based stream monitoring program.

Cleaner Streams Together.









State Agencies and Academic Institutions







County Agencies



Municipalities



Friends Groups



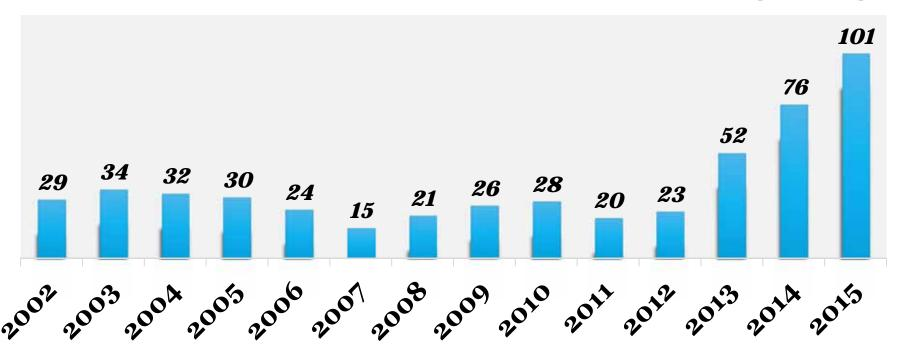




PAST AND FUTURE: GROWTH IN MONITORING SITES

Started in 2002

....and still growing

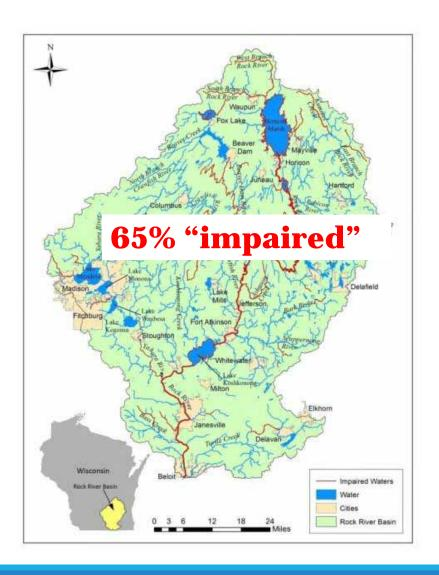


OUR CHALLENGE

2,932 total stream miles

Major pollutants total phosphorus (43%) total suspended solids/sediments (37%)

Since 1998 no stream or river has been "delisted"



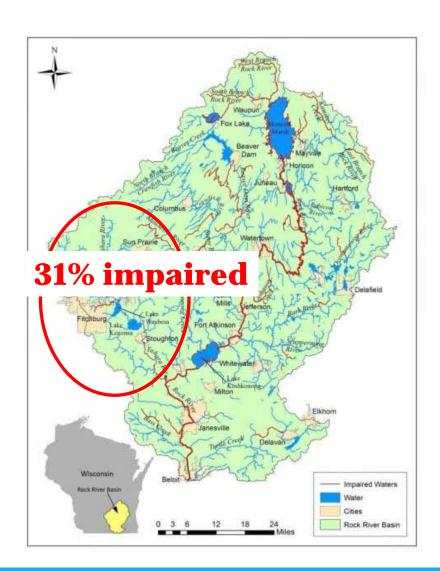
AN OPPORTUNITY

Partnering with Yahara Watershed Improvement Network (Yahara WINs)

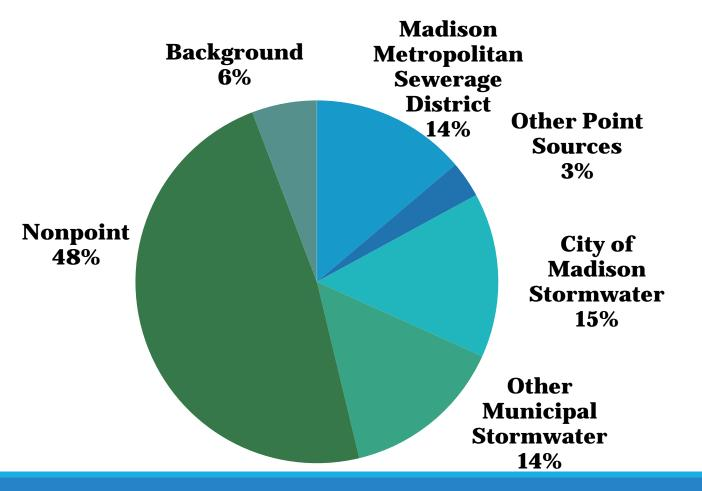
Major pollutants

- *total phosphorus (47%)
- *total suspended solids/sediments (19%)





MULTIPLE SOURCES OF POLLUTION IN YAHARA RIVER WATERSHED



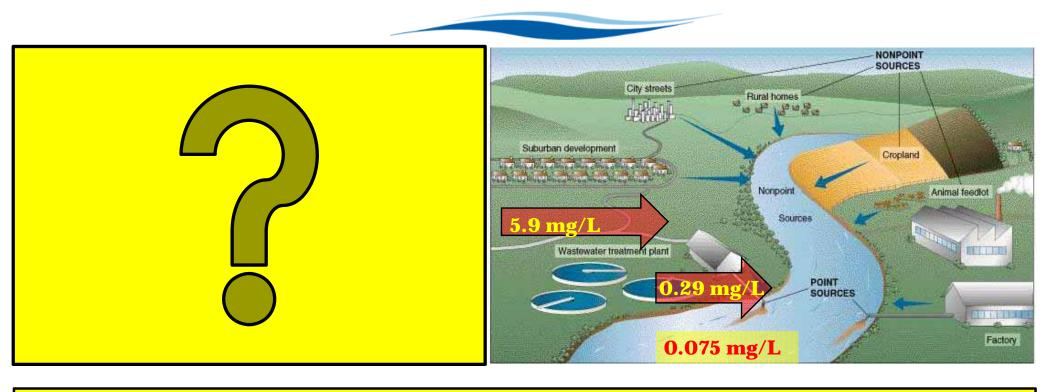






HOW TO MEET PERMIT REQUIREMENTS

Madison Metropolitan Sewerage District



Reduce total phosphorus by 106,000 lbs/year

ADAPTIVE MANAGEMENT OPTION

- > Option for **SOME** Municipalities and Industries
- > Reductions in Phosphorus from Multiple Sources
- > Conservation Practices on Agriculture Land
- > GOAL: achieve phosphorus water quality criterion in surface water
- > REQUIREMENT: in-stream monitoring

Yahara Watershed Improvement Network Participants

<u>Cities</u>	<u>Villages</u>	<u>Towns</u>	<u>Others</u>	Other Interested Parties*
Fitchburg Madison Middleton Monona Stoughton Sun Prairie	Arlington Cottage Grove DeForest Maple Bluff McFarland Oregon Shorewood Hills Waunakee Windsor	Blooming Grove Bristol Burke Cottage Grove Dunn Middleton Westport	Clean Lakes Alliance Clean Wisconsin Dane County MG&E MMSD Sand County Foundation Stoughton Utilities USGS WDNR Yahara Pride Farm Group USEPA Region 5	DATCP CARPC River Alliance Yahara Lakes Association Friends of Badfish Creek Friends of Pheasant Branch Rock River Coalition

Significant investment required by Yahara WINs Partners and is to be proportional to TMDL required reductions

~ \$123 Million over the next 20-years

HOW TO MEASURE SUCCESS WHILE ALSO ENGAGING WATERSHED RESIDENTS





34 CITIZEN BASED STREAM MONITORING STATIONS

Rock River Coalition & Yahara WINs Partnership

GOALS

- 1. Provide water quality data for smaller creeks and tributaries
- 2. Increase the frequency of water quality monitoring
- 3. Provide *actual* stream water quality data to verify reductions not just modelled reductions!
- 4. Increase community/citizen engagement



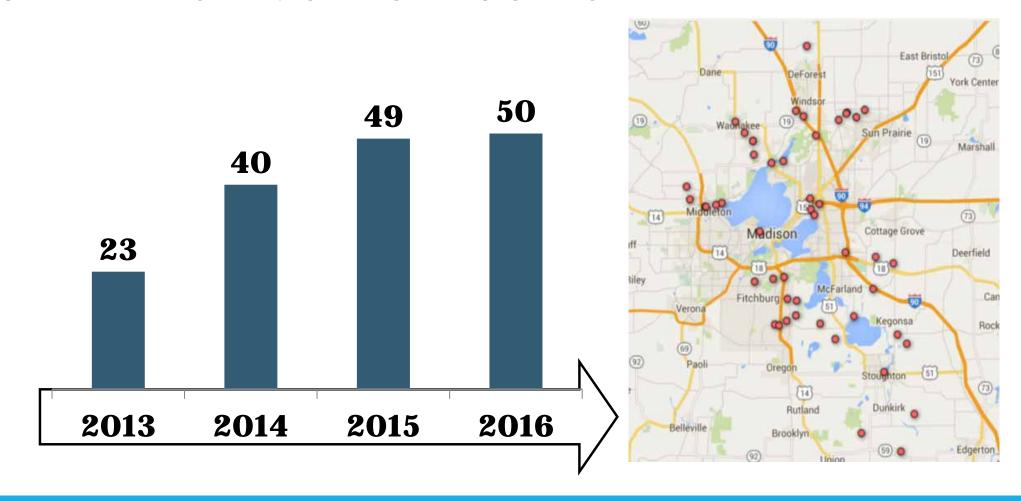
KEY INGREDIENTS

- 1. Volunteer Stream Monitoring Champions
- 2. Nimble Organizational Structure To Encourage New Projects
- 3. Accepted Methods and Procedures
- 4. Partnerships



"Partnerships can be beneficial to help reduce overhead monitoring costs, and to maximize the public's involvement and connection to the watershed project." The Adaptive Management Technical Handbook, (WDNR, 01/07/2013)

CITIZEN BASED MONITORING SITES



DATA COLLECTED

Monthly Samples Collected By Volunteers

All Samples Analyzed by Madison Metropolitan Sewerage Treatment Plant Lab

- **□** Total Phosphorus
- **□** Total Suspended Solids
- **□** Ortho-Phosphorus
- □ Ammonia
- **□** Nitrate
- **□** Nitrite
- □ TKN



DATA COLLECTED

NOT JUST NUTRIENTS

....Monthly Baseline Data Also

- □ Dissolved Oxygen (mg/L & saturation)
- □ Water Temperature
- □ Water Clarity
- **☐** Flow: when possible
- ☐ Biotic Index: at least twice a season

....Continuous Stream Temperature Also




MEASURES OF SUCCESS

72 Volunteer Participants Since 2013

78% Retention Rate

~370 Nutrient Samples Collected By Volunteers and Analyzed by Madison Metropolitan Sewerage District

Energized and engaged local resource groups



NEXT STEPS.....

- 1. Create partnerships to collect flow data on low gradient, mucky streams
- 2. Work with Madison Metropolitan Sewerage District and WDNR to upload nutrient data to SWDV
- 3. Enhance collaboration in the use of citizen stream monitoring data with other partners including USGS, Dane County, UW-Madison, and local resource groups

Thank you.

Questions?

